
Development & Infrastructure Services Committee Meeting

Agenda for Monday 8 July 2013





NOTICE OF MEETING DEVELOPMENT & INFRASTRUCTURE SERVICES COMMITTEE

Dear Councillors

Notice is hereby given that the next meeting of the Development & Infrastructure Services Committee will be held in the Council Chambers, Administration Centre, 2 Railway Road, Kalamunda on **Monday 8 July 2013 at 6.30pm**.

Clayton Higham

Acting Chief Executive Officer

3 July 2013

Our Vision and Our Values

Our Vision

The Shire will have a diversity of lifestyle and people. It will take pride in caring for the natural, social, cultural and built environments and provide opportunities for people of all ages.

Our Core Values

Service — We deliver excellent service by actively engaging and listening to each other.

Respect – We trust and respect each other by valuing our difference, communicating openly and showing integrity in all we do.

Diversity – We challenge ourselves by keeping our minds open and looking for all possibilities and opportunities.

Ethics – We provide honest, open, equitable and responsive leadership by demonstrating high standards of ethical behavior.

Our Aspirational Values

Prosperity – We will ensure our Shire has a robust economy through a mixture of industrial and commercial development.

Harmony – We will retain our natural assets in balance with our built

Courage - We take risks that are calculated to lead us to a bold new future.

Creativity - We create and innovate to improve all we do.




INFORMATION FOR THE PUBLIC ATTENDING COMMITTEE OR COUNCIL MEETINGS

Welcome to this evening's meeting. The following information is provided on the meeting and matters which may affect members of the public.

If you have any queries related to procedural matters, please contact a member of staff.

Council Chambers - Seating Layout



Public Gallery



Standing Committee Meetings – Procedures

- 1. Standing Committees are open to the public, except for Confidential Items listed on the Agenda.
- 2. Shire of Kalamunda Standing Committees have a membership of all 12 Councillors.
- 3. Unless otherwise advised a Standing Committee makes recommendations only to the next scheduled Ordinary Council Meeting.
- 4. Members of the public who are unfamiliar with meeting proceedings are invited to seek advice prior to the meeting from a Shire Staff Member.
- 5. Members of the public are able to ask questions at a Standing Committee Meeting during Public Question Time. The questions should be related to the purposes of the Standing Committee.
- 6. Members of the public wishing to make a comment on any Agenda item may request to do so by advising staff prior to commencement of the Standing Committee Meeting.
- 7. Comment from members of the public on any item of the Agenda is usually limited to three minutes and should address the Recommendations at the conclusion of the report.
- 8. To facilitate the smooth running of the meeting, silence is to be observed in the public gallery at all times except for Public Question Time.
- 9. All other arrangements are in general accordance with Council's Standing Orders, the Policies and decision of person chairing the Committee Meeting.

Emergency Procedures

Please view the position of the Exits, Fire Extinguishers and Outdoor Assembly Area as displayed on the wall of Council Chambers.

In case of an emergency follow the instructions given by Council Personnel.

We ask that you do not move your vehicle as this could potentially block access for emergency services vehicles.

Please remain at the assembly point until advised it is safe to leave.

INDEX

| OFFICIAL OPENING | 6 |
|---|--|
| ATTENDANCE, APOLOGIES AND LEAVE OF ABSENCE PREVIOUSLY APPROVED | 6 |
| PUBLIC QUESTION TIME | 6 |
| PETITIONS/DEPUTATIONS | 6 |
| CONFIRMATION OF MINUTES OF PREVIOUS MEETING | 6 |
| ANNOUNCEMENTS BY THE PERSON PRESIDING WITHOUT DISCUSSION | 7 |
| MATTERS FOR WHICH MEETING MAY BE CLOSED | 7 |
| DISCLOSURE OF INTERESTS | 7 |
| REPORTS TO COUNCIL | 7 |
| APPLICATION TO KEEP MORE THAN TWO DOGS – LOT 105 (47) OXFORD COURT, MAIDA VALE | 12 |
| | |
| MOTIONS OF WHICH PREVIOUS NOTICE HAS BEEN GIVEN | |
| QUESTIONS BY MEMBERS WITHOUT NOTICE | 38 |
| QUESTIONS BY MEMBERS OF WHICH DUE NOTICE HAS BEEN GIVEN | 38 |
| URGENT BUSINESS APPROVED BY THE PERSON PRESIDING OR BY DECISION | 38 |
| MEETING CLOSED TO THE PUBLIC | 38 |
| CLOSURE | 38 |
| | ATTENDANCE, APOLOGIES AND LEAVE OF ABSENCE PREVIOUSLY APPROVED |

AGENDA

1.0 OFFICIAL OPENING

2.0 ATTENDANCE, APOLOGIES AND LEAVE OF ABSENCE PREVIOUSLY APPROVED

3.0 PUBLIC QUESTION TIME

A period of not less than 15 minutes is provided to allow questions from the gallery on matters relating to the functions of this Committee. For the purposes of Minuting, these questions and answers are summarised.

<u>Development & Infrastructure Services Committee Meeting 10 June 2013</u>

- Q. Regarding Item 35, Request to Initiate an Amendment to the Metropolitan Region Scheme Forrestfield/High Wycombe Industrial Area Stage 3, Mr English and Mr George asked if the rates would change for the existing residents or if this would rest on the owner to change the status of the property. The Acting Chief Executive Officer took this on notice.
- A. The rate in the dollar charged for a property is based on the Land Use of the property. The Zoning of the property does NOT determine the Rate in the dollar for annual Shire Rates.

By way of example a property may be Zoned 'Industry GRV' but may still be used as a private residence. The Land use of that property would be set as 'SINGLE - RESIDENTIAL' (General GRV) for the purpose of determining the Rate in the dollar.

Only if the use of the property changed to industrial would it be changed.

4.0 PETITIONS/DEPUTATIONS

5.0 CONFIRMATION OF MINUTES OF PREVIOUS MEETING

Voting Requirements: Simple Majority

| 5.1 | That the Minutes of the Development & Infrastructure Services Committee |
|-----|---|
| | Meeting held on 10 June 2013 are confirmed as a true and accurate record of |
| | the proceedings. |

Moved:

Seconded:

Vote:

Statement by Presiding Member

"On the basis of the above Motion, I now sign the minutes as a true and accurate record of the meeting of 10 June 2013".

6.0 ANNOUNCEMENTS BY THE PERSON PRESIDING WITHOUT DISCUSSION

7.0 MATTERS FOR WHICH MEETING MAY BE CLOSED

7.1 Nil.

8.0 DISCLOSURE OF INTERESTS

8.1 **Disclosure of Financial and Proximity Interests**

- a. Members must disclose the nature of their interest in matters to be discussed at the meeting. (Sections 5.60B and 5.65 of the *Local Government Act 1995.*)
- b. Employees must disclose the nature of their interest in reports or advice when giving the report or advice to the meeting. (Sections 5.70 and 5.71 of the *Local Government Act 1995*.)

8.2 **Disclosure of Interest Affecting Impartiality**

a. Members and staff must disclose their interest in matters to be discussed at the meeting in respect of which the member or employee had given or will give advice.

9.0 REPORTS TO COUNCIL

Please Note: declaration of financial/conflict of interests to be recorded prior to dealing with each item.

Declaration of financial / conflict of interests to be recorded prior to dealing with each item.

41. Application To Keep More Than Two Dogs – Lot 105 (47) Oxford Court, Maida Vale

Previous Items Nil

Responsible Officer Director Development & Infrastructure Services

Service Area Health & Ranger Services File Reference RA-ANC-011: ICS-55952

Applicant TK Porges
Owner BR & TK Porges

PURPOSE

1. To consider an application for an exemption under Section 26(3) of the *Dog Act* 1976 to keep more than two dogs.

BACKGROUND

2. The applicant at Lot 105 (47) Oxford Court, Maida Vale has recently applied to Council requesting permission to keep more than two dogs on the property.

DETAILS

3. The applicant is requesting the approval to keep the following dogs at the above property.

| | Breed | Sex | Sterilised | Colour | Name | Registration Number | Age | Local Authority |
|----|------------|-----|------------|------------|-------|------------------------|-----|--------------------|
| 1. | Rottweiler | F | Yes | Black/Tan | Izzy | 13-3784 | 4 | Kalamunda |
| 2. | Husky | М | No | White/Grey | Benji | 13-3794 | 1 | Kalamunda |
| 3. | Labrador | М | No | Brown | Milo | 13-3783 | 2.5 | Kalamunda |

4. In considering the merit of the application, an inspection was undertaken by Ranger Services to ensure the premises are appropriately sized to be capable of effectively and comfortably housing three dogs and to confirm that the fences and gates are compliant with the *Dog Act 1976*.

STATUTORY AND LEGAL CONSIDERATIONS

- 5. The property at Lot 105 (47) Oxford Court Maida Vale is 9,104sqm and is zoned Special Rural.
- 6. The application for exemption to the Shire's Dogs Local Law 2010 is made under Section 26(3) of the *Dog Act 1976*.

7. Clause 3.2 of the Local Law reads:

"3.2 Limitation on the number of dogs

- This clause does not apply to premises which have been
 - (a) licensed under part 4 as an approved kennel establishment; or
 - (b) granted an exemption under Section 26(3) of the Dog Act, 2 dogs over the age of 3 months and the young of those dogs under that age."
- 8. If Council refuses to permit three dogs on this property, the applicant has the right to appeal the decision through the State Administrative Tribunal within 28 days of notification in writing by the Shire.

POLICY CONSIDERATIONS

9. Nil.

COMMUNITY ENGAGEMENT REQUIREMENTS

- 10. When applications are received by the Shire to keep more than two dogs, a Ranger will attend the properties immediately adjoining the applicant's property to ascertain if they have any objections. This process is undertaken by interview or, if the resident is not home at the time, a standard letter is left in their letterbox advising of the application.
- 11. There are eight adjoining properties within the vicinity of the applicant's property that may be directly affected as shown in the Location Map below. The occupants of these properties have been contacted by the attending Ranger, three properties have supported the application and five have not responded.

Location Map

12.



FINANCIAL CONSIDERATION

13. Nil.

STRATEGIC COMMUNITY PLAN

Strategic Planning Alignment

14. Kalamunda Advancing: Strategic Community Plan to 2023

OBJECTIVE 1.5 To provide a safe environment for the entire community to enjoy.

Strategy 1.5.1 Provide support for community safety through education, awareness raising programs and a responsive Ranger service.

SUSTAINABILITY

Social Implications

15. Council needs to consider that having more than two dogs may create excessive dog barking noise that can interfere with the peace, comfort or convenience of neighbours within the immediate vicinity of the property concerned.

Economic Implications

16. Nil.

Environmental Implications

17. Nil.

RISK MANAGEMENT CONSIDERATONS

- 18. It is the opinion of the inspecting Ranger that the property is appropriately sized and capable of effectively and comfortably housing three dogs. The Ranger can also confirm that the fences and gates are compliant with the *Dog Act 1976*.
- 19. It is, therefore, considered there is minimal risk associated with the approval of this application.

OFFICER COMMENT

- 20. In considering this application for exemption, the following two options are available:
 - a. Council may grant an exemption pursuant to Section 26(3) of the *Dog Act 1976* subject to conditions, or
 - b. Council may refuse permission to keep more than two dogs.

- 21. As part of the assessment process, officers have recorded that no formal complaints have been received against this property or these dogs.
- 22. It is recommended that the application to keep more than two dogs is supported and is noted that this approval may be varied or revoked should any dog complaints be received which are considered reasonable.

Voting Requirements: Simple Majority

OFFICER RECOMMENDATION (D&I 41/2013)

That Council:

| 1. | Pursuant to Clause 3.2 of the Shire of Kalamunda Dogs Local Law 2010 made under Section 26(3) of the <i>Dog Act 1976</i> , grant the exemption to the application of Lot 105 (47) Oxford Court, Maida Vale to keep three dogs on this property. |
|-----------|---|
| Moved: | |
| Seconded: | |
| Vote: | |

Declaration of financial / conflict of interests to be recorded prior to dealing with each item.

42. Proposed Pedestrian Access Way Closure – Bongiovanni Court and Pruiti Crescent, Lesmurdie

Previous Items Nil

Responsible Officer Director Development & Infrastructure Services

Service Area Development Services

File Reference BN-07/GEN Applicant J Marelich

Owner Nil

Attachment 1 Photograph of the Pedestrian Access Way from

Bongiovanni Court

Attachment 2 Submission Table

PURPOSE

1. To consider a request to close the pedestrian access way ("PAW") abutting Lots 30 (7) and 31 (6) Bongiovanni Court, Lot 43 (331) Lesmurdie Road, Lot 42 (21) Rootes Road and Lot 195 (45) Pruiti Crescent, Lesmurdie. Refer to (Attachment 1).

BACKGROUND

2. Land Details:

| Land Area: | 254sqm |
|----------------------------------|----------------|
| Local Planning Scheme Zone: | Residential R5 |
| Metropolitan Region Scheme Zone: | Urban |

Locality Plan

3.



- 4. The PAW contains a Shire drainage main, is situated at the end of the Bongiovanni Court cul-de-sac and leads to private property.
- 5. In December 1998, Council supported a request to close the PAW, and requested the then Department of Land Administration ("DOLA") identify costs payable for the closure.
- 6. The costs were provided by DOLA however as some of the landowners whose property abutted the PAW did not want to pay all of the associated costs in the closure of the PAW, the closure did not proceed.

DETAILS

- 7. The PAW between Bongiovanni Court and Pruiti Crescent, Lesmurdie was created primarily to accommodate drainage.
- 8. It was intended that upon subdivision of Lot 195 (45) Pruiti Crescent, at the northern end, the PAW would be extended. However Lot 195 has not been subdivided and thus the PAW terminated at its southern boundary.

STATUTORY AND LEGAL IMPLICATIONS

9. PAW closure requests are dealt with in accordance with the *Land Administration Act 1997*, supplemented by the *Land Administration Regulations 1998* and ultimately the request will be determined by the Department of Planning.

POLICY IMPLICATIONS

Designing Out Crime Strategy

- 10. The Designing Out Crime Strategy is a crime prevention strategy which aims to reduce opportunities for crime through the design and management of the built environment.
- 11. The PAW does not allow for pedestrian movement between areas because it is a dead end, it is not lit at night and therefore there is the potential for anti-social behaviour to occur.

COMMUNITY ENGAGEMENT REQUIREMENTS

- 12. The proposed closure was advertised to the adjoining landowners and referred to the utility providers, a sign was also placed at the Bongiovanni Court end of the PAW.
- During the advertising period two objections which provided comments, and 14 non-objections were received. Refer to the Submission Table (Attachment 2).
- 14. Four non-objections were also received from the utility providers.

FINANCIAL CONSIDERATION

15. Nil.

STRATEGIC COMMUNITY PLAN

Strategic Planning Alignment

16. Kalamunda Advancing: Strategic Community Plan to 2023

OBJECTIVE 4.3 - To ensure the Shire's development is in accord with the Shire's statutory and legislative obligations and accepted urban design planning standards.

Strategy 4.3.5

Incorporate best practice principles for designing out crime and encourage private developers and owners to do the same.

SUSTAINABILITY

Social Implications

17. Closing the PAW would reduce the potential for anti-social behaviour to occur along the PAW.

Economic Implications

18. Nil.

Environmental Implications

19. Closure of the PAW would not result in a substantial increase in the usage of private vehicles due to another PAW between Mario Court and Rootes Road.

RISK MANAGEMENT CONSIDERATIONS

20. Nil.

OFFICER COMMENT

- 21. The PAW does not connect through to Pruiti Crescent and therefore serves no purpose in providing pedestrian access to nearby bus routes.
- 22. To access or egress the PAW from the northern end (Pruiti Crescent) requires access over private land, otherwise it would have no function effectively terminating at the boundary of Lot 195 Pruiti Crescent. Having a PAW which can only function by using private land for access and egress is not ideal, albeit this has clearly been the case for many years.

- 23. Closure of the PAW would not result in a substantial increase in the usage of private vehicles, or increase in the walking distance to nearby public open space and bus stops, due to another PAW between Mario Court and Rootes Road.
- 24. If the PAW was closed and the land amalgamated with adjoining properties, an easement would be created over the existing drainage main which goes through it.

Voting Requirements: Simple Majority

OFFICER RECOMMENDATION (D&I 42/2013)

That Council:


1. Recommends to the Department of Planning that the request to close the Pedestrian Access Way abutting Lots 30 (7) and 31 (6) Bongiovanni Court, Lot 43 (331) Lesmurdie Road, Lot 42 (21) Rootes Road and Lot 195 (45) Pruiti Crescent, Lesmurdie, be supported as it is not considered to be of importance in the local pedestrian/cyclist network.

| wovea. | |
|-----------|--|
| Seconded: | |
| Vote: | |

Moved:

Attachment 1

Proposed Pedestrian Access Way Closure Bongiovanni Court and Pruiti Crescent, Lesmurdie Photograph of the Pedestrian Access Way from Bongiovanni Court



Proposed Pedestrian Access Way Closure Bongiovanni Court and Pruiti Crescent, Lesmurdie **Submission Table**

| | Submission | Details | | Cor | nments |
|----|--|---|-----------------------------------|--------|---|
| 1. | C Torney 1 Mario Court | Object to the | e proposal | | |
| | LESMURDIE WA 6076 | a) | Kids might need access | a) | Noted, however the pedestrian access way does not provide any access. |
| | | b) | People taking pets for walk | b) | Noted. |
| 2. | P Rowland 31 LESMURDIE Rd | Objection: Although we rarely use the footpath now because it is overgrown, we would prefer that it remain open. | | | |
| | LESMURDIE WA 6076 | | | Noted. | |
| 3. | H Bishop 14 Rootes Road, LESMURDIE WA 6076 | No Objection | ח | Noted. | |
| 4. | W Plumb 1 Bongiovanni Crt | No Objection | 1 | | |
| | LESMURDIE WA 6076 | That would b | oring more privacy for residents. | Noted. | |

| 5. | B Baker 33 Pruiti Crescent LESMURDIE WA 6076 | No Objection To my knowledge, the north end of the footpath is on private land. It has never been used as a right way and therefore closing it should not adversely affect anyone. | Noted. |
|----|---|--|---------------------|
| 6. | J Harapeet 4 Bongiovanni Crt LESMURDIE WA 6076 | a) During their 13 years residents on that area, that laneway hasn't been open. As a result of dirt and not proper fencing. It has never been maintained by council in this area. b) Once neighbours could use part of the lane to access the rear of their block which they are improving. | a) Noted. b) Noted. |
| 7. | P Campbell 35 Pruiti Crescent LESMURDIE WA 6076 | No Objection | Noted. |
| 8. | E Arnold 8 Rootes Road LESMURDIE WA 6076 | No Objection | Noted. |
| 9. | A Matters 2 Mario Court LESMURDIE WA 6076 | No Objection | Noted. |

| 10 | B Bradley 7 Rootes Road LESMURDIE WA 6076 | No Objection | Noted. |
|----|--|---|---------------------|
| 11 | Trevor Graham Thiel 13 Rootes Rd LESMURDIE WA 6076 | No Objection | Noted. |
| 12 | S Andro 6 Rootes Rd LESMURDIE WA 6076 | No Objection | Noted. |
| 13 | K Gunter 5 Bongiovanni Crt LESMURDIE WA 6076 | No Objection | Noted. |
| 14 | T Whitsed 20 Rootes Rd LESMURDIE WA 6076 | No Objection | Noted. |
| 15 | P Pruili 327 LESMURDIE Rd LESMURDIE WA 6076 | No Objection A Footpath to nowhere. | Noted. |
| 16 | M Lewis 12 Rootes Rd LESMURDIE WA 6076 | No Objection a) No access for the last 6 years. b) They have been applying to close the pedestrian access way in the past as they feel they have very little privacy on their block as there is no fence. | a) Noted. b) Noted. |

| | | c) There is another PAW less than 100m away that connects Mario Court to Rootes Rd. | • |
|----|---|---|--------|
| 17 | Water Corporation PO Box 100 LEEDERVILLE WA 6902 | No Objection | Noted. |
| 18 | Telstra Corporation Forecasting & Area Planning Locked Bag 2525 PERTH WA 6001 | No Objection | Noted. |
| 19 | WA Gas Networks Pty Ltd Land Management Coordinator PO Box W2030 PERTH WA 6846 | No Objection | Noted. |
| 20 | Western Power Western Power Locked Bag 2520 PERTH WA 6001 | No Objection | Noted. |

Declaration of financial / conflict of interests to be recorded prior to dealing with each item.

43. Local Planning Scheme No. 3 Amendment - Rezone from Public Purpose to Special Rural and Additional Uses – Lot 7 (25) and Lot 4255 (29) Lewis Road, Wattle Grove

Previous Items Nil

Responsible Officer Director Development & Infrastructure Services

Service Area Development Services

File Reference PG-LPS-003

Applicant Nil

Owner Shire of Kalamunda

Attachment 1 Local Planning Strategy Key Elements Plan

PURPOSE

1. To consider an amendment to Local Planning Scheme No. 3 ("Scheme") to rezone Lot 7 (25) Lewis Road to grant additional uses of Community Purposes and Place of Worship and rezone Lot 4255 (29) Lewis Road, Wattle Grove, from Public Purpose (Hall/Community Centre) to Special Rural, and allow for the additional uses Community Purpose and Place of Worship.

BACKGROUND

2. Land Details:

| Land Area: | 1.02ha (each lot) |
|------------------------------------|--|
| Local Planning Scheme Zone: | Local Reserve – Public Purpose (Hall/Community Centre)(Lot 4255) Special Rural (Lot 7) |
| Metropolitan Regional Scheme Zone: | Rural |

Locality Plan

3.



- 4. Lot 7 is vacant land.
- 5. Lot 4255 contains a community hall and associated car parking, which has been previously occupied by Swan TAFE.
- 6. Surrounding properties contain single dwellings and associated outbuildings. It should be noted that the Shire also owns the properties which abut the south west and north west boundaries.
- 7. Nearby properties are zoned Special Rural under the Scheme.
- 8. If the amendment is approved by the Minister for Planning the property will have no subdivision potential because it is less than 2 hectares in area.
- 9. The surrounding properties, with the exception of the property at the rear, have been identified in the Shire's Local Planning Strategy ("the Strategy") as being a Foothills Investigation Area with the intention of being rezoned to Residential Bushland. Refer to the Local Planning Strategy Key Elements Plan (Attachment 1).
- 10. The proposed Residential Bushland zoning would allow for minimum lots size ranging from approximately 2,000sqm to 4,000sqm in area.

DETAILS

- 11. It is proposed to rezone Lot 4255 from Public Purpose (Hall/Community Centre) to Special Rural.
- 12. Approval is also being sought to allow for the uses Community Purpose and Place of Worship to be considered on the subject properties, in addition to those already able to be considered in the Special Rural zone.

STATUTORY AND LEGAL IMPLICATIONS

- The *Town Planning Regulations 1967* and *Planning and Development Act 2005* establish procedures relating to amendments to local planning schemes. If Council resolves to adopt the proposed amendment, then ultimately the amendment will be determined by the Minister for Planning.
- 14. If the amendment is approved by the Minister, applications for land uses such as Community Purpose and Place of Worship could be considered, subject to planning approval being obtained from the Shire.
- 15. Clause 4.2.2 (Objectives of the Zones Special Rural) of the Scheme stipulates that an objective of the Special Rural zone is to retain the amenity in a manner consistent with orderly and proper planning.

16. Clause 4.5 (Additional Uses) of the Scheme stipulates that "despite anything contained in the Zoning Table, the land specified in Schedule 2 may be used for the specific use or uses that are listed in addition to any uses permissible in the zone in which the land is situated subject to the conditions set out in Schedule 2 with respect to that land".

POLICY IMPLICATIONS

17. Nil.

COMMUNITY ENGAGEMENT REQUIREMENTS

- 18. If the amendment was initiated by Council, the Amendment would be formally advertised for 42 days in accordance with the provisions of the *Town Planning Regulations 1967* and *Planning and Development Act 2005*.
- 19. The amendment would be required to be advertised in the form of a notice being published in a district newspaper. A sign advertising the proposal would also be required to be erected on the subject property.

FINANCIAL CONSIDERATION

20. Nil.

STRATEGIC COMMUNITY PLAN

Strategic Planning Alignment

21. Kalamunda Advancing: Strategic Community Plan to 2023

OBJECTIVE 5.2 – To deliver alternative funding strategies through property development to fund future investments.

Strategy 5.2.3 Assess and preserve land reserved for Public Purpose where it provides a benefit to the broader community.

SUSTAINABILITY

Social Implications

22. Nil.

Economic Implications

23. If approved, the proposed land uses will potentially create more employment opportunities for local residents.

Environmental Implications

24. Nil.

RISK MANAGEMENT CONSIDERATIONS

25. Nil.

OFFICER COMMENT

- 26. The proposed zoning is considered appropriate as it is the same zoning as nearby properties.
- The proposed additional uses are considered acceptable as they will not have an impact on the amenity of the area.
- 28. Considering the above, it is recommended that Council initiates the amendment.

Voting Requirements: Simple Majority

OFFICER RECOMMENDATION (D&I 43/2013)

That Council:

1. Initiates the amendment to Local Planning Scheme No. 3, in accordance with the following:

PLANNING AND DEVELOPMENT ACT 2005 RESOLUTION DECIDING TO AMEND A LOCAL PLANNING SCHEME SHIRE OF KALAMUNDA LOCAL PLANNING SCHEME NO. 3

AMENDMENT NO.

Resolved that the Council in pursuance of Part 5 of the *Planning and Development Act 2005* amend the above Local Planning Scheme by:

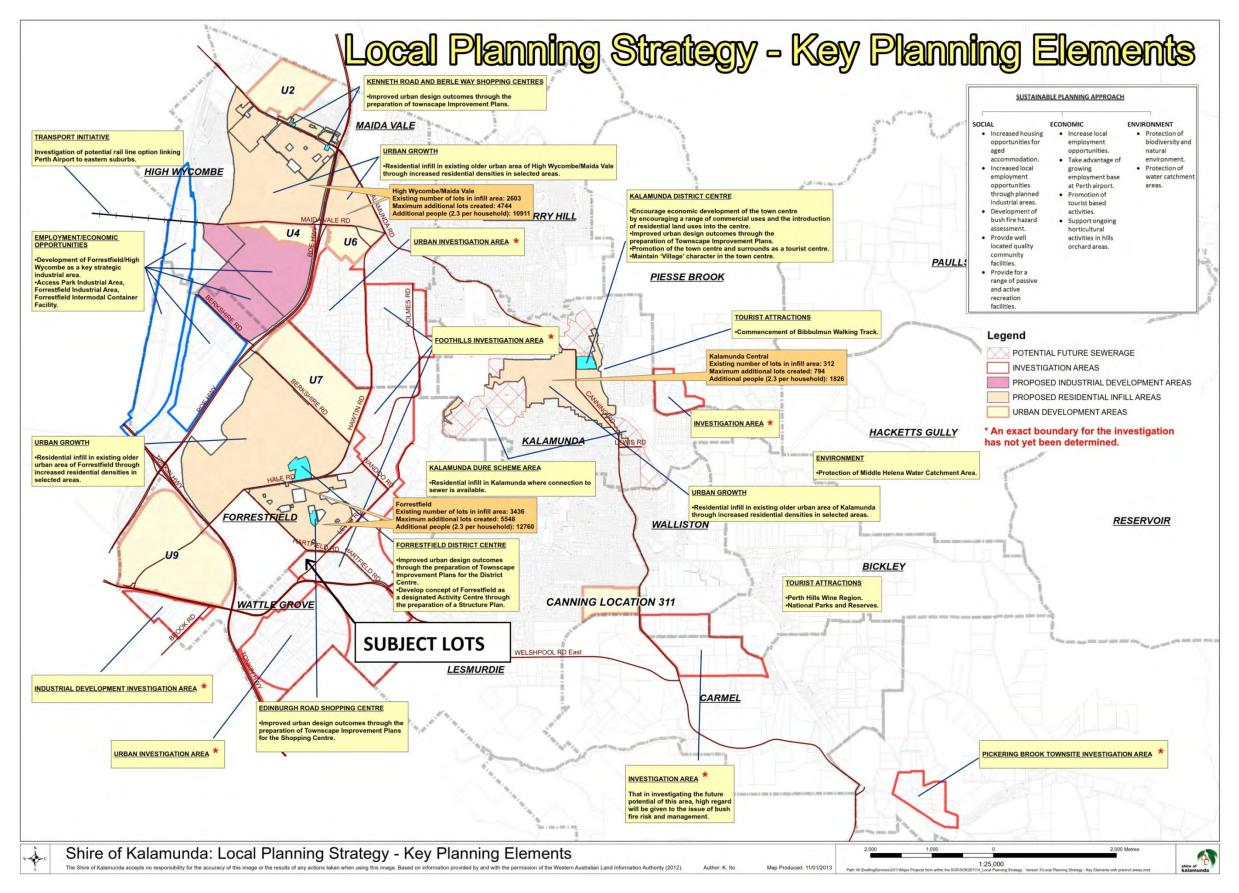
- 1. Rezoning Lot 4255 (29) Lewis Road, Wattle Grove, from Public Purpose (Hall/Community Centre) to Special Rural.
- 2. Inserting the following into Schedule 2 (Additional Uses) of the Scheme:

| No. | Description of Land | Additional Use | Conditions |
|------|--|---|---|
| A 49 | Lot 7(25) and Lot 4255 (29) Lewis Road, Wattle Grove | Community Purpose and Place of Worship. | Uses are not permitted unless approval is granted by Council ("D"). |

The amendment documents being adopted by Council and the Amendment being formally advertised for 42 days in accordance with the provisions of the *Town Planning Regulations 1967*, without reference to the Western Australian Planning Commission.

| Moved: | | |
|-----------|--|--|
| Seconded: | | |
| Vote: | | |

Attachment 01
Local Planning Scheme No. 3 Amendment - Rezone from Public Purpose to Special Rural and Additional Uses – Lot 5 (33) and 4255 (29) Lewis Road, Wattle Grove Local Planning Strategy Key Elements Plan



Declaration of financial / conflict of interests to be recorded prior to dealing with each item.

44. Hills Orchard Study Review (2013)

Previous Items Nil

Responsible Officer Development & Infrastructure Services

Service Area Development Services

File Reference PG-STU-003

Applicant Shire of Kalamunda

Owner Various

Attachment 1 Map of the Study Area

Attachment 2 Local Planning Scheme No 3 Zoning Map
Attachment 3 <u>Draft Hills Orchard Study Review (2013)</u>
Attachment 4 <u>Draft Hills Orchard Review (2013)</u> Appendices

PURPOSE

1. To endorse the Hills Orchard Study Review (2013) for public consultation purpose.

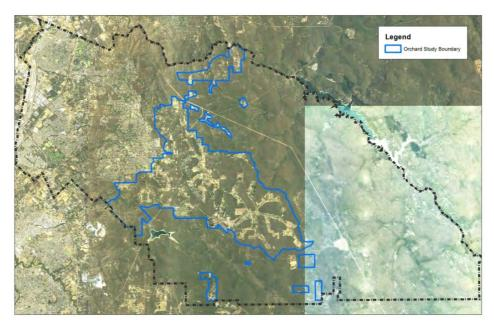
BACKGROUND

Land Details:

| Aggregate Land Area: | 2,326 hectares |
|------------------------------------|--|
| | Rural Agriculture, Rural Landscape Interest, Rural Conservation, Special Rural |
| Metropolitan Regional Scheme Zone: | Rural and Parks and Recreation |

Locality Plan

3.



The subject land is zoned "Rural" under the MRS and "Rural Agriculture", "Rural Landscape Interest", "Rural Conservation" and "Special Rural" under

the Shire's Local Planning Scheme No 3 ("LPS No 3") (Refer Attachment 2). There is an area within the study boundaries zoned "Urban" under the MRS and "Residential Bushland" under the LPS No 3 that has not been considered under this review.

- 4. The subject land covers an area of approximately 2,320 hectares of the localities of Bickley, Carmel, Pickering Brook Canning Mills, Hacketts Gully, Pauls Valley and Piesse Brook. This is the same area covered by the original Hills Orchard Study plus additional properties with relevant rural zoning. Small parts of Kalamunda, Lesmurdie and Walliston are also part of the Study Area.
- 5. The Hills Orchard Study, completed in 1987, evaluated some of physical, social and economic factors affecting the land contained within rural areas of the Shire. Study recommendations were incorporated into District Planning Scheme No 2 and later in the current Local Planning Scheme No 3.
- 6. Local Planning Strategy, adopted by the WA Planning Commission in February 2013, makes recommendation for a review of the original Hills Orchard Study and consideration of the potential for further subdivision, development and opportunities for tourism in the area.

DETAILS

- 7. For a number of years, there has been a steady flow of requests for changes from the landowners in the area. Both the growers, as well as the landowners whose land is not under production have identified issues caused by the perceived lack of flexibility of land use and the inability to subdivide their land.
- 8. Based on the findings of the community workshops in December 2007, the Local Planning Strategy recommended a review of the original Hills Orchard Study. The purpose of this review was to understand the current land use and trends in the area. Also to consider the existing strategies, policies, statutory requirements and other regulations that govern the land use and the lot sizes in the study area.
- 9. Shire officers commenced the review in late 2011. A working group was formed, consisting of the growers and community member's representatives, Councillors and staff. A number of meetings were held during which the picture of the issues facing local growers became clearer.
- 10. The main issues that growers have been facing for a number of years are:
 - The availability of water has been steadily reduced and it is known that the trend will continue.
 - The loss of markets most growers are not big enough to sell to the large food providers, local markets are too small to accommodate all the growers and the international market has become too competitive because of the inclusion of countries with cheaper labour costs.
 - Younger generations have largely chose to work in other industries which has resulted in a growing number of ageing growers who are struggling to cope with the demands of horticultural work on their own.

- The inability to subdivide large rural landholdings results in the fragmentation of the traditional horticultural family units as young people are forced to move out of the area in order to be able to purchase their own property.
- Some pest controlling chemicals are being banned from use, making pest control management considerably harder and less cost effective.
- 11. Representatives from the WA Planning Commission, the Department of Agriculture and Food and the Department of Water were included in the working group meetings on regular basis. Each State Department was a major stakeholder in this process and it was crucial to have their input throughout. Equally, it was important for them to understand and recognise the issues that people in the area were facing.
- 12. Following the initial review of the original study, the discussions and the research of the available literature and information on comparable cases in Western Australia, Australia and overseas, the following were defined as the main objectives of this review:
 - To allow traditional growers more flexibility in land uses.
 - To encourage additional land uses ancillary to the primary horticultural production.
 - To consider a potential for future subdivision in the area.
 - To review the current zoning in the area.
 - To create incentives and support horticultural production in the area.
 - To protect rural character of the area through landscape protection and
 - To protect the quality of water.
- 13. In considering the potential for future changes in the area, a number of State policies have to be taken into consideration:

State Planning Policy 2.5 - Agricultural and Rural Land Use Planning

14. Under this Policy the Hills Orcharding Area is listed as a Priority Agriculture Zone. The Policy applies to all the land zoned Rural under the Metropolitan Regional Scheme and the fundamental principles of this policy are:

The State's priority agricultural land resource should be protected from development that might lead to the alienation or diminished productivity, any tourist uses should be incidental to the primary agricultural use and any proposal to rezone, subdivide or develop for any beneficial non-agricultural use should be done by means of an Agricultural Impact Assessment.

State Planning Policy 2.7 - Public Drinking Water Source Policy

15. The objective of this Policy is to ensure that the land use and development within the Public Drinking Water Source Areas is compatible with the long term management of water resources for public water supply.

Development Control Policy 3.4 - Subdivision of Rural Land

16. This operational Policy guides the subdivision of rural land to achieve the four key objectives of State Planning Policy 2.5 to protect agricultural land, plan for rural settlement, minimise land use conflict and manage natural resources.

Middle Helena Catchment Area Land Use and Water Management Strategy

17. This Strategy provides the framework for land use planning and water management in the catchment area. The trategy faces pressures from development for housing, reduction and degradation of agricultural production and an increasing need for tourism opportunities.

Recommendations of the Review

- 18. The following are the recommendations of the Review of the Hills Orchard Study Review (2013):
 - Review current zoning in the Study area to identify where changes in zoning can be proposed based on the predominant land use, land capability, and trends observed in the areas.
 - Establish a Priority Agriculture zone with potential for future subdivision.
 Within the new Priority Agriculture zone, allow for consideration of
 creation of Priority Agriculture Ancillary lots to allow for land uses such
 as agri-tourism and single dwellings.
 - Facilitate the direction for the future of the area by defining and clarifying the vision, guided and supported by an overarching Economic Development Strategy.
 - Address the agriculture protection objectives for the area by acknowledging the importance of a collaborative approach between all the relevant State Agencies, particularly the Department of Water, Water Corporation, Department of Agriculture and Food WA, Tourism WA, Department of Planning, and the local government.

STATUTORY AND LEGAL CONSIDERATIONS

19. Nil.

POLICY CONSIDERATIONS

20. Nil.

COMMUNITY ENGAGEMENT REQUIREMENTS

21. In the course of the preparation of the review document, all the potentially affected landowners have been contacted with an extensive questionnaire. The aim of this initial consultation was to get a broader picture of the opportunities and constraints as perceived by the landowners. The response rate was 37% and has shown a general support for change both in terms of subdivision as well an interest in the increase of tourism activities.

Following the adoption of the draft Hills Orchard Study Review (2013) the next phase is the formal public consultation process.

FINANCIAL CONSIDERATION

23. Although the majority of work on the review has been done in-house, a land capability consultant was engaged at the final stage of the drafting of the document. Consultant's fees were paid through the budgetary allocation for this project.

STRATEGIC COMMUNITY PLAN

Strategic Planning Alignment

- 24. Kalamunda Advancing: Strategic Community Plan to 2023
 - Strategy 4.2.3 Engage with stakeholders to determine the most appropriate land use strategy for the future of the Hills Orchard Region.
 - Strategy 5.4.2 Ensure tourism development is integrated into planning in regards to the Perth Hills.

SUSTAINABILITY

Social Implications

- 25. An ageing population of landowners within the orcharding area and inability to encourage younger the generation to continue in the industry.
- 26. The fragmentation of the traditional orcharding families being one of the most important factors in the decline of the agriculture in the area.
- One of the objectives of the review is seeking to find the way to encourage young families to stay in the area and to stay connected to the agricultural land in some fashion.

Economic Implications

- 28. Economic viability of orcharding in the Kalamunda Hills have been severely diminished in the years since the original Hills Orchard Study was published.
- 29. There has been a significant loss of international market, due to competition from the countries that have the advantage of cheaper labour and operational costs.
- 30. Most of the hills growers are too small to supply the large supermarket chains and the local markets are too small to accommodate all the local growers.
- 31. A number of the orchards are of marginal economic viability but producers remain in the industry as they feel they have no other choice due to a difficulty in selling larger properties or because of family history and commitment to orcharding.

Environmental Implications

- Most of the Study area is within the Middle Helena Catchment Area. Water resource protection objectives are strongly reinforced in the planning system by SPP 2.7 (2003) Public Drinking Water Source Policy and SPP 2.9 (2006) Water Resources. Almost all rural zoned land within the Kalamunda Hills Orchard Study is currently Priority 2 classification.
- 33. Because the proclaimed surface water catchment area is in close proximity to a rapidly growing capital city and in the part significantly affected by the declining rainfall, it is suggested that the policy objectives relating to public drinking water source protection will be important in determining future possible changes in the area.
- 34. The Shire of Kalamunda is currently in the process of compiling the Bushfire Management Strategy and bushfire danger zone mapping, and when completed, the Strategy will have implications on the potential for further rezoning and the subdivision in areas of extreme bushfire risk.

RISK MANAGEMENT CONSIDERATIONS

- 35. Should the recommendations of this review be implemented through the amendments to the Local Planning Scheme No 3 and further subdivision facilitated through the Study area, there is a potential for further loss of agricultural land. Considering that the trend has been for reduction of agricultural land, despite the statutory instruments currently in place, it is fair to conclude that the decline in agricultural production will continue anyway, if nothing is changed.
- Therefore, the risk associated with the proposed changes is considered minor, in comparison with the potential benefits the changes might facilitate.

OFFICER COMMENT

- The orchard industry in Kalamunda is characterised by family run businesses that have historically depended on the extended family labour, particularly during the times of the economic stress. Considering current economic viability of orcharding in the area, high establishment costs and long return periods for new orchards, it is unlikely there will be any substantial expansion of areas under crop within the Study Area. Therefore, the objective of this review should be to provide means for retention of current agricultural uses by assisting orchard businesses to continue operating as traditional lower cost family run enterprises.
- 38. Lot size restrictions aimed at land resource protection (current 12 ha minimum with the possibility for 6 ha minimum, subject to conditions in "Rural Agriculture" zone) have been in place since the first Hills Orchard Study was completed in 1988, during which time there has been a 22% reduction in the area under the crop. It is quite clear that the lot size controls alone have not been a sufficient tool in ensuring the retention of orcharding industry in the Kalamunda Hills area.

- 39. Although supportive in principle of strategic agricultural land resource protection objectives, the long term retention of Hills Orchard Area will need a whole government approach. The pressures the orchardists are facing are predominantly related to markets, produce prices and water availability and those factors are outside the Shire's control.
- 40. Until such time that a whole of government approach is developed and implemented to assist the survival of the predominantly small, family run enterprises within the Hills Orchard area, the Shire seeks to assist by responding to the orchardists requests for planning and lot size flexibility. In doing this, it has to be emphasised that the Shire is not encouraging fragmentation of existing areas under crop. It will continue to support the minimum lot sizes recommended by the Department of Water and the WA Planning Commission for protection of water quality within the Public Drinking Water Source Areas that encompass most of the Hills Orchard Area.
- This review has brought together all the major stakeholders in the Study Area and is an important step in progression towards a constructive solution for the area.

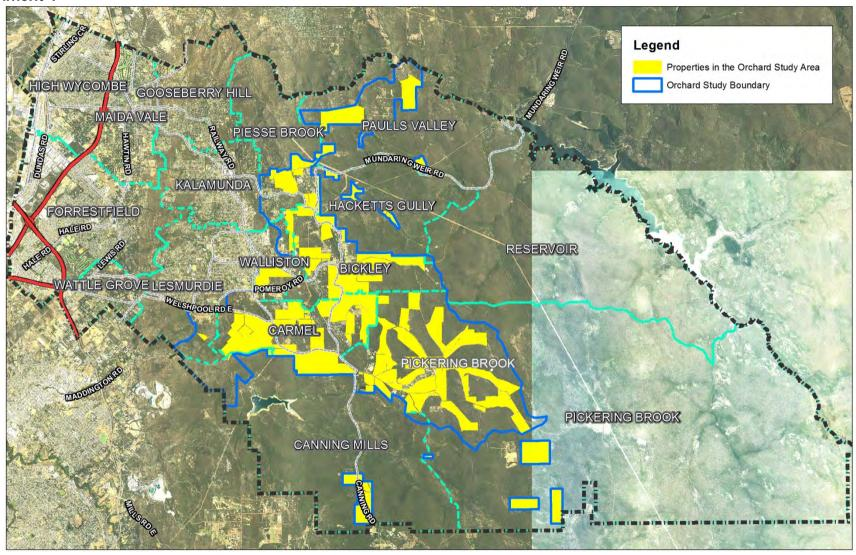
Voting Requirements: Simple Majority

OFFICER RECOMMENDATION (D&I 44/2013)

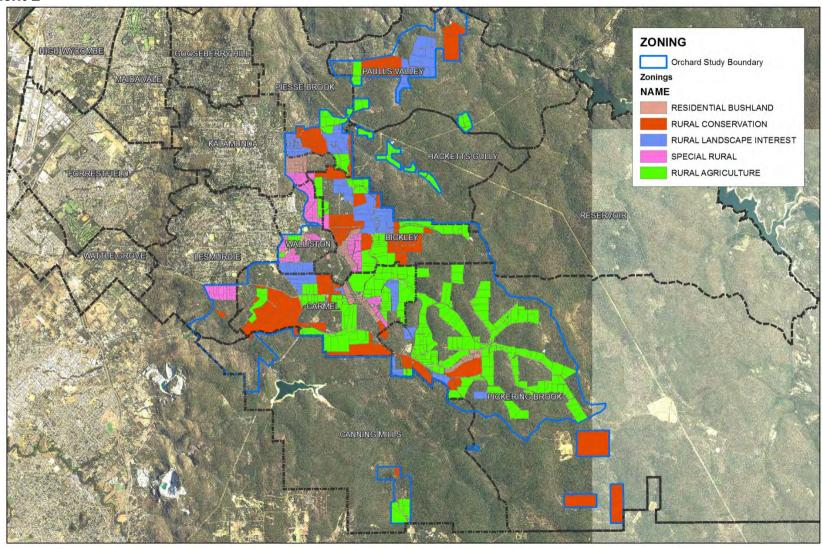
That Council:

- 1. Endorses the draft Hills Orchard Study Review (2013) (Attachment 3) and draft Hills Orchard Study Review (2013) Appendices (Attachment 4) for a 60 day public consultation period.
- 2. Notes that to assist in the public consultation process an Information Brochure will be prepared to summarise the Hills Orchard Study Review (2013).

| Moved: | | |
|-----------|--|--|
| Seconded: | | |
| Vote: | | |



HILLS ORCHARD STUDY REVIEW- MAP OF THE STUDY AREA **Aerial Photo Map**



HILLS ORCHARD STUDY REVIEW- LOCAL PLANNING SCHEME NO 3 ZONING MAP **Zoning Map**

Hills Orchard Study Review (2013)

Click **HERE** to go directly to the document

Draft Hills Orchard Study Review (2013) Appendices

Click **HERE** to go directly to the document

| 10.0 | MOTIONS OF WHICH PREVIOUS NOTICE HAS BEEN GIVEN |
|------|---|
| 11.0 | QUESTIONS BY MEMBERS WITHOUT NOTICE |
| 12.0 | QUESTIONS BY MEMBERS OF WHICH DUE NOTICE HAS BEEN GIVEN |
| 13.0 | URGENT BUSINESS APPROVED BY THE PERSON PRESIDING OR BY DECISION |
| 14.0 | MEETING CLOSED TO THE PUBLIC |
| 15.0 | CLOSURE |