## RAY OWEN OVAL REDEVELOPMENT

96 GLADYS ROAD, LESMURDIE, WA.

## DRAWING SCHEDULE:

 SE\_11694\_F000
 COVER SHEET AND DRAWING SCHEDULE

 SE\_11694\_F010
 GENERAL NOTES AND LEGEND

 SE\_11694\_F100
 SITE CLEARING LAYOUT PLAN

 SE\_11694\_F150
 BULK EARTHWORKS LAYOUT PLAN

 SE\_11694\_F200
 GENERAL ARRANGEMENT LAYOUT PLAN

 SE\_11694\_F250
 SITE SECTIONS - SHEET 1 OF 2

 SE\_11694\_F251
 SITE SECTIONS - SHEET 2 OF 2

 SE\_11694\_F300
 STORMWATER DRAINAGE LAYOUT PLAN

 SE\_11694\_F300
 STORMWATER DRAINAGE LAYOUT PLAN

 SE\_11694\_F350
 STORMWATER DRAINAGE LONG SECTIONS - SHEET 1 OF 3

 SE\_11694\_F351
 STORMWATER DRAINAGE LONG SECTIONS - SHEET 2 OF 3

 SE\_11694\_F351
 STORMWATER DRAINAGE LONG SECTIONS - SHEET 3 OF 3

 SE\_11694\_F351
 STORMWATER DRAINAGE LONG SECTIONS - SHEET 3 OF 3

 SE\_11694\_F500
 IRRIGATION LAYOUT PLAN

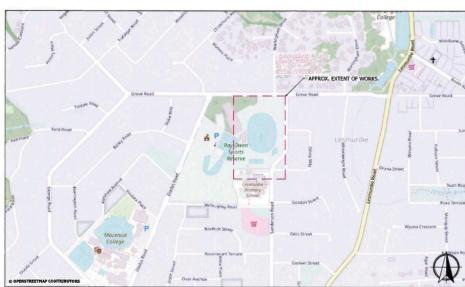
 SE\_11694\_F500
 IRRIGATION NOTES LEGEND AND SCHEDULE

 SE\_11694\_F500
 IRRIGATION DETAILS

 SE\_11694\_F600
 PAYEMENT PROFILES AND DETAILS

 SE\_11694\_F700
 1.05m HIGH FENCE DETAILS

6.0m HIGH BEHIND GOAL NETTING DETAILS



Coron Road

Line

Chart Road

Thart Road


Flora Service

Sign

To Service

The Serv

OVERALL SITE LAYOUT PLAN
ALL AERIAL IMAGERY USED IN THE PRODUCTION OF THIS DRAWING SET HAVE BEEN UNDER LICENSE FROM METROM.





P3	05/04/24	RKC	BGC	JDH	PRELIMINARY ISSUE
P2	31/01/24	RKC	BGC	JDH	PRELIMINARY ISSUE
P1	13/12/37	RKC	BGC	JDH	PRELIMINARY ISSUE
Issue	Date	By	Chkd	Appd	Description

Job Title
RAY OWEN OVAL
REDEVELOPMENT

Drawing Title
COVER SHEET
AND DRAWING SCHEDULE

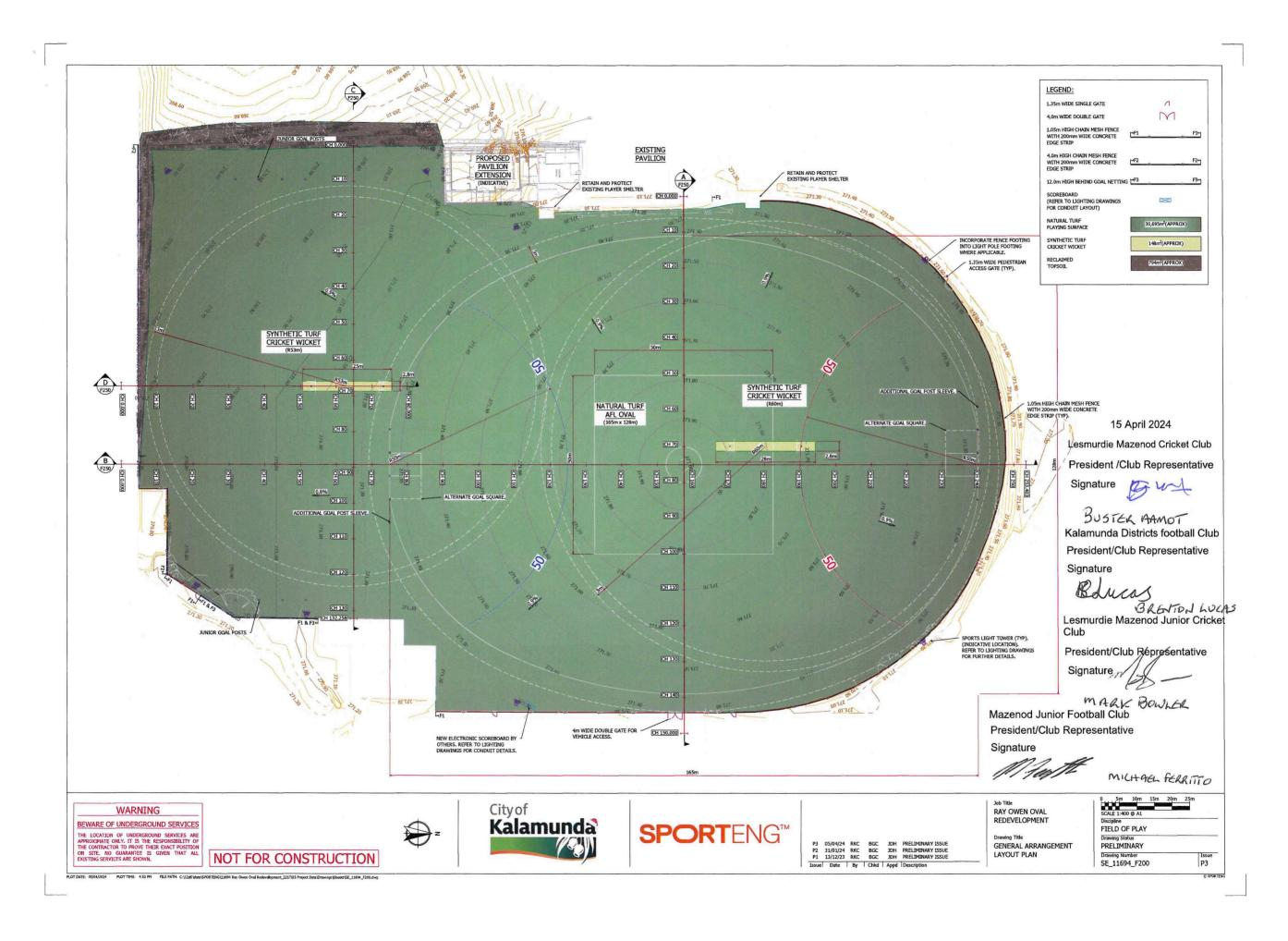
Discipline
FIELD OF PLAY
Drawing Status
PRELIMINARY
Drawing Number Issue
SE\_11694\_F000 P3

NOT FOR CONSTRUCTION

LOCALITY PLAN - 96 GLADYS ROAD, LESMURDIE, WA, 6076.

City of Kalamunda

120



City of Kalamunda